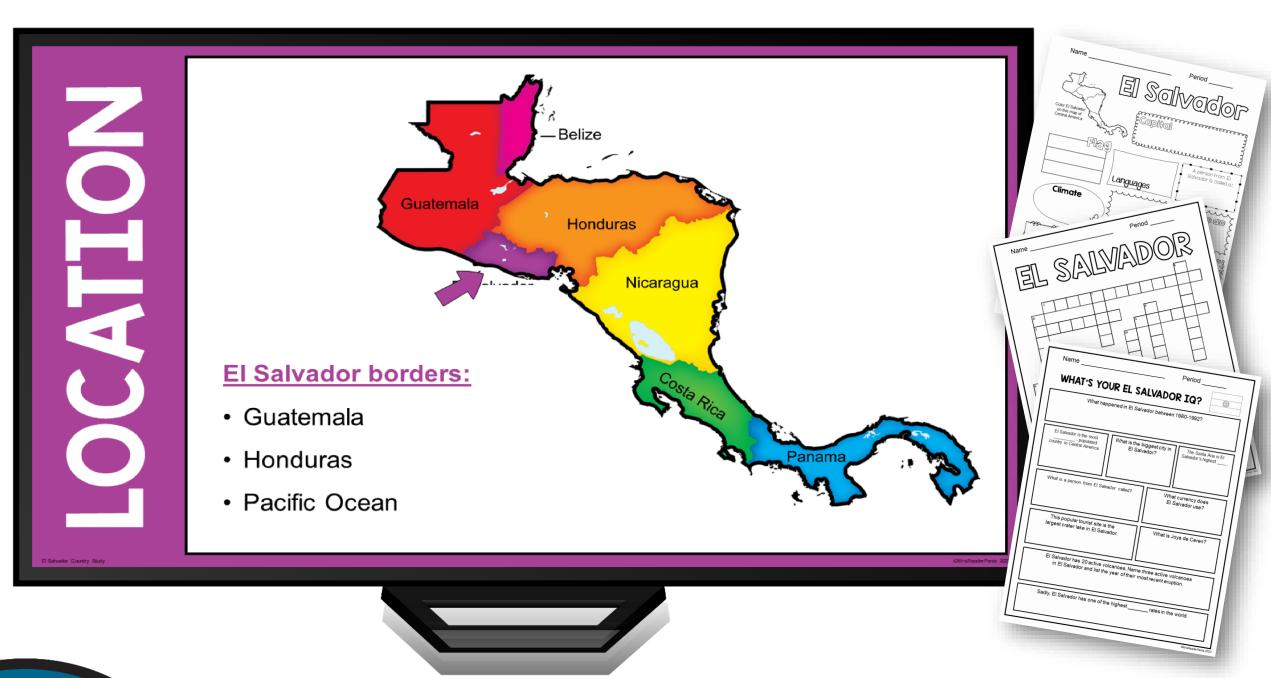
#### INCLUDES GOOGLE SLIDES

# EL SALVADOR Country Study



GRADES 6-9 Includes 3 PDF activities, answer keys, and 30-slide presentation




# EL SALVADOR PRESENTATION

#### EL SALVADOR - DETAILED MAP

Look closely at this map.

What information can you discern about El Salvador from this map?

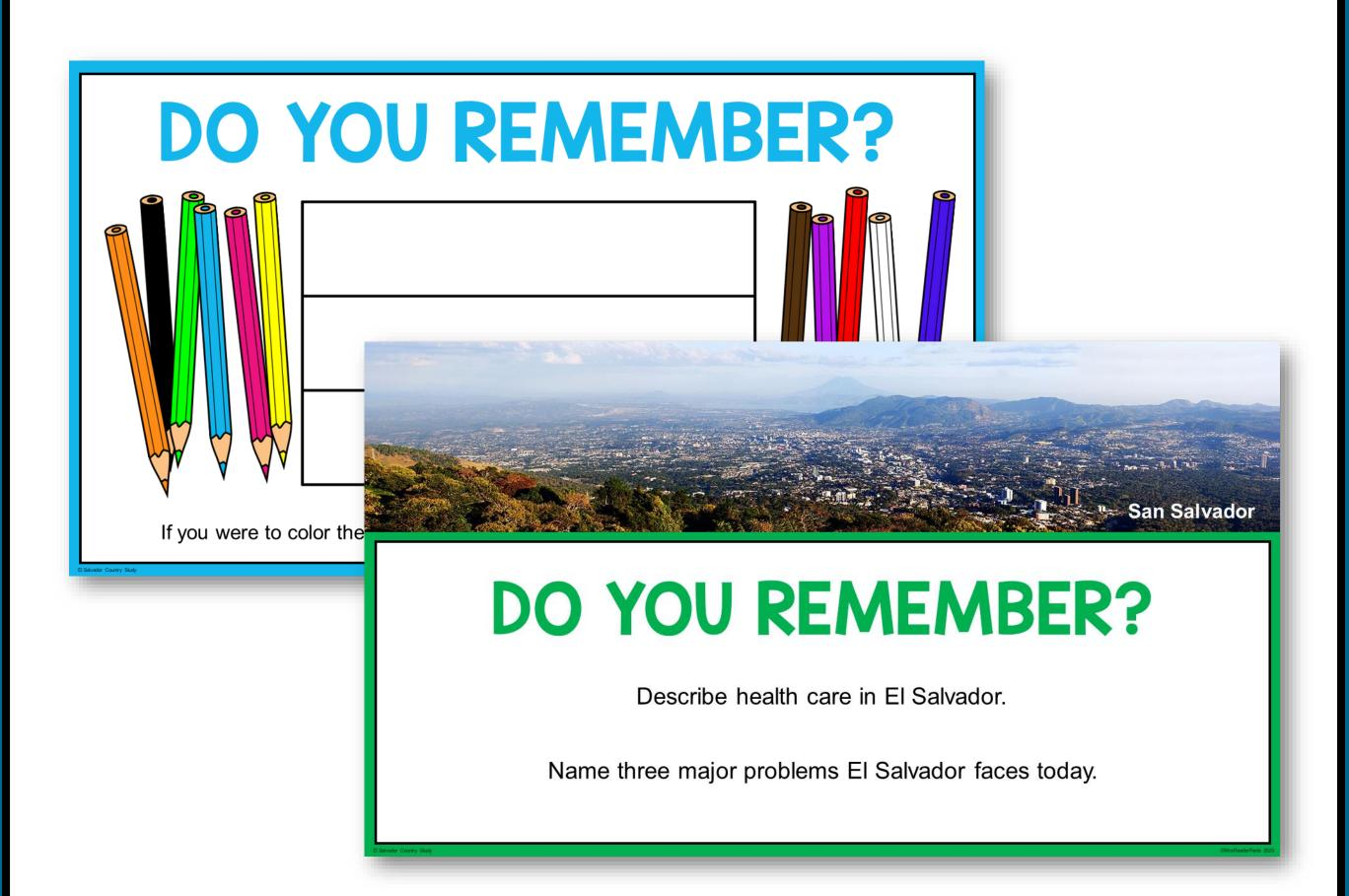


#### **EDUCATION**

- Literacy rate (percentage of people over age 15 who can read and write) = 89.1%
- Literacy rate is much higher for the younger population than the older population – only 67% literacy rate among adults over age 65
- Free and compulsory education up to age 15 (many do not make it that far in school though)
- Up to 75% of children in rural areas do not complete their basic education
- School runs 5 hours per day, Monday Friday
- School year runs from January to November

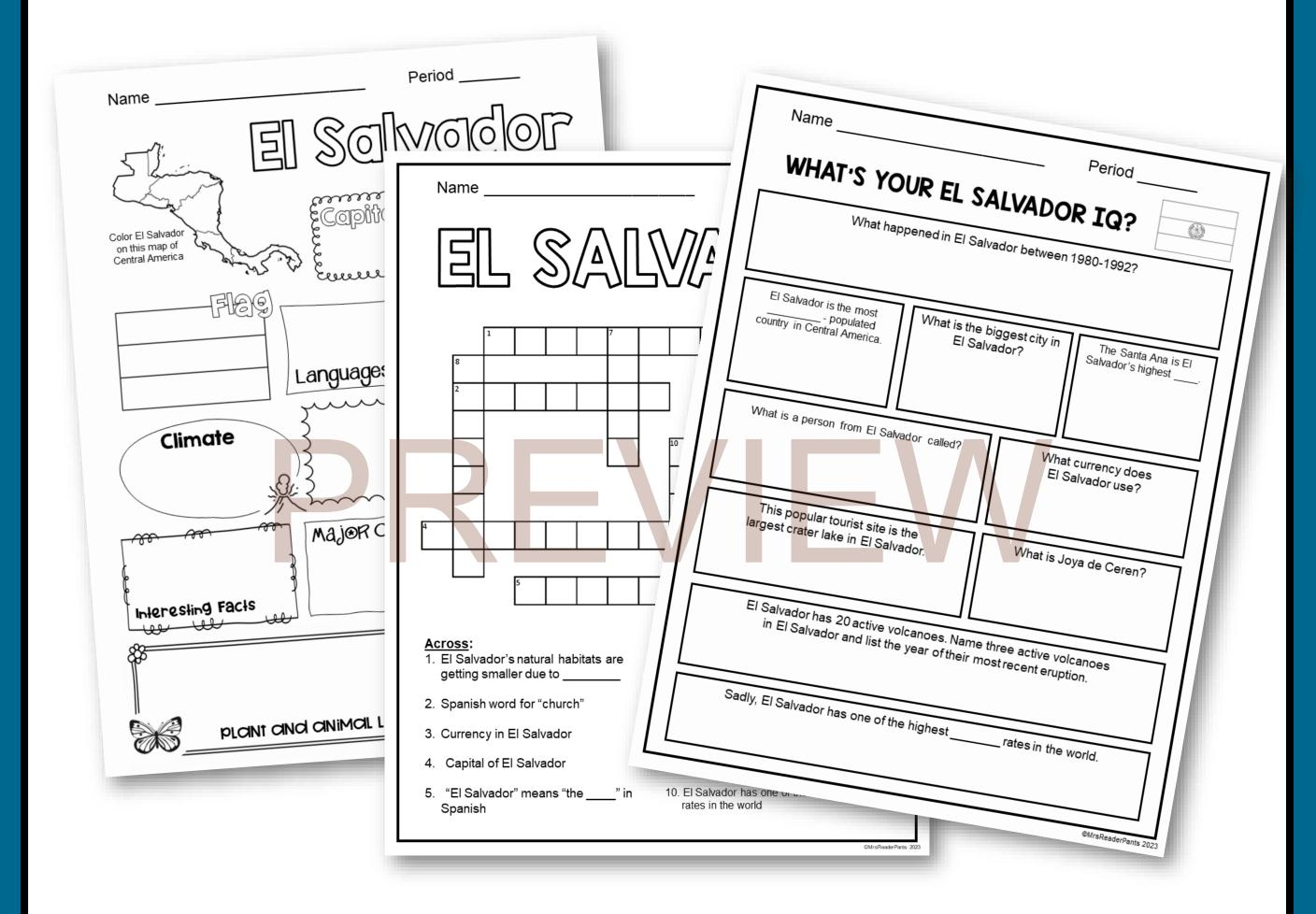
30 slides teach students to find El Salvador on a map, plus information about the people, places, climate, economy, government, education, and problems.

## DO YOU REMEMBER...?



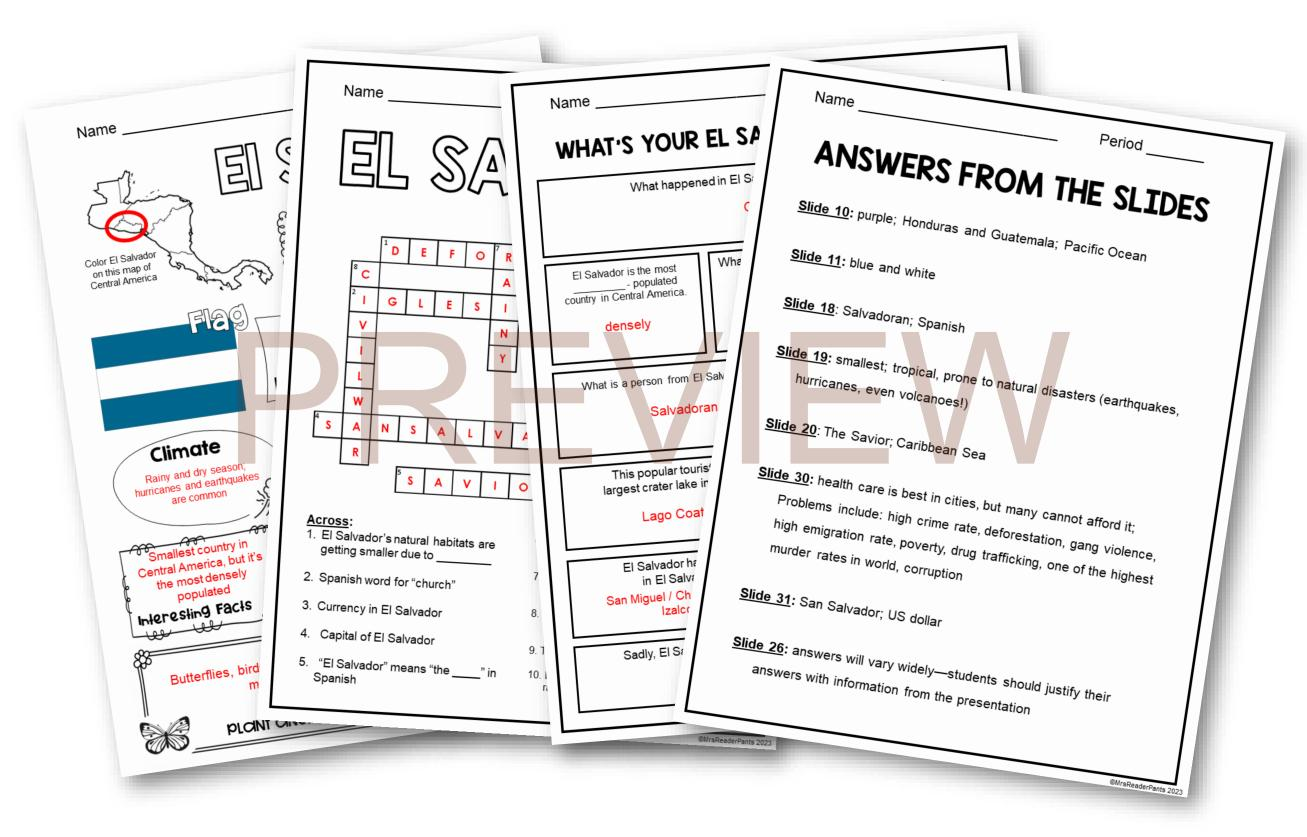
Review questions appear every few slides. These may be recall questions (What is the capital?) or discussion questions (Would you want to visit El Salvador?)

# 3 PDF ACTIVITIES



Three printable activities help review information in the presentation. Activities are NOT EDITABLE.

# ANSWER KEYS INCLUDED



All activities and "Do You Remember" slides in the presentation include answer keys.

### MORE COUNTRY STUDIES

